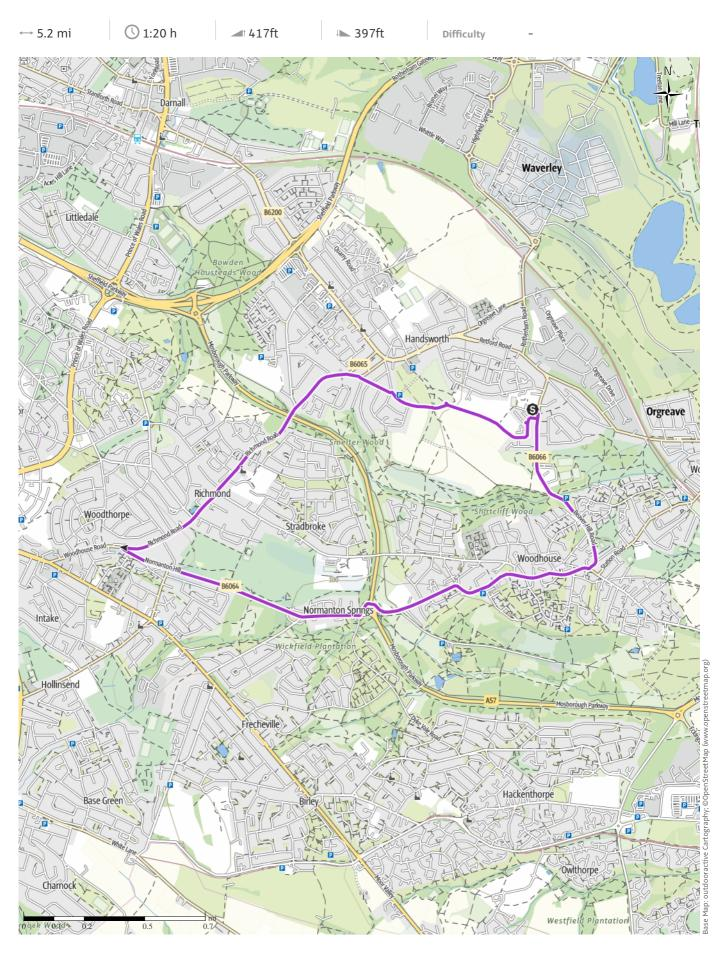
HRH20 - The Short One

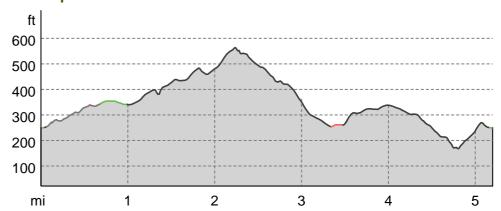


outdooractive

Road surface

— Asphalt	0.6 mi
Dirt road	0 mi
— Way	0.4 mi
— Path	0.2 mi
Street	4 mi

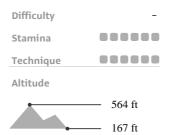
Elevation profile



route data

Running

Distance	\longleftrightarrow	5.2 m	i
Duration	()	1:20 h	
Ascent	_	417 ft	
Descent	1	397 ft	



Best time of year

JAN	FEB	MAR
APR	MAY	JUN
JUL	AUG	SEP
ОСТ	NOV	DEC

Ratings

Authors
Experience
Landscape

Community

.....

More route data



Andrew Lewis
Update: May 16, 2022

Option is 4mile

Takeaway route for iPhone and Android



Scan QR code, save this route offline, share with friends and more...

Website

https://out.ac/17e9mA

HRH20 - The Short One

outdooractive

Legend

Topography		Topographic signs	
♥	Wood, forest	* 1	Summit cross
	Moor, swamp, marsh	• 🛦	Elevation point
	Heath	3 { }	Rock
		' ⊼	Cave
	Residential area with single building	L	Church
	Industrial area	i i	Chapel
	with single building Cemetery	† [†] †	Cemetery
	Golf course	н Й и	Palace/Castle
		=	Abbey
	Sportsfield, stadium	•	Monument
	Stadium	岡	Ruin
-	Open-air pool	*	Mine
	Vineyard	◎ *	Cairn
Sec. 15	Petrograph	(十) 	Broadcasting tower
	Country border	†	Windwheel
	State border	⊕ ¥	Water-/windmill
	District border	*	Viewpoint
900	Contour line		
	Special use area		
	Nature reserve		
Road and track		Lifts and railway	
A7	Motorway	<u> </u>	Ropeway lift
B309	Highway	<u> —</u> б—	Gondola lift
L333	Statal road	——————————————————————————————————————	Chairlift
0A8	Road	——————————————————————————————————————	Ski-, draglift
	Main agricultural road		Aerial ropeways
	Agricultural road		Railway
	Trail		Suburban train
	Via Ferrata		Subway
			Tram
		т	Railway station