

Handsworth

B6065

### HRH 16 - Town End Trot

Littledale

Þ

2



Manor

P

Intake

Charnock

Charnigek Wood

Near Hill Clough Wood

F

P

Manor Top

Gleadless

P

Manor Park

犬 Running



B6200

P

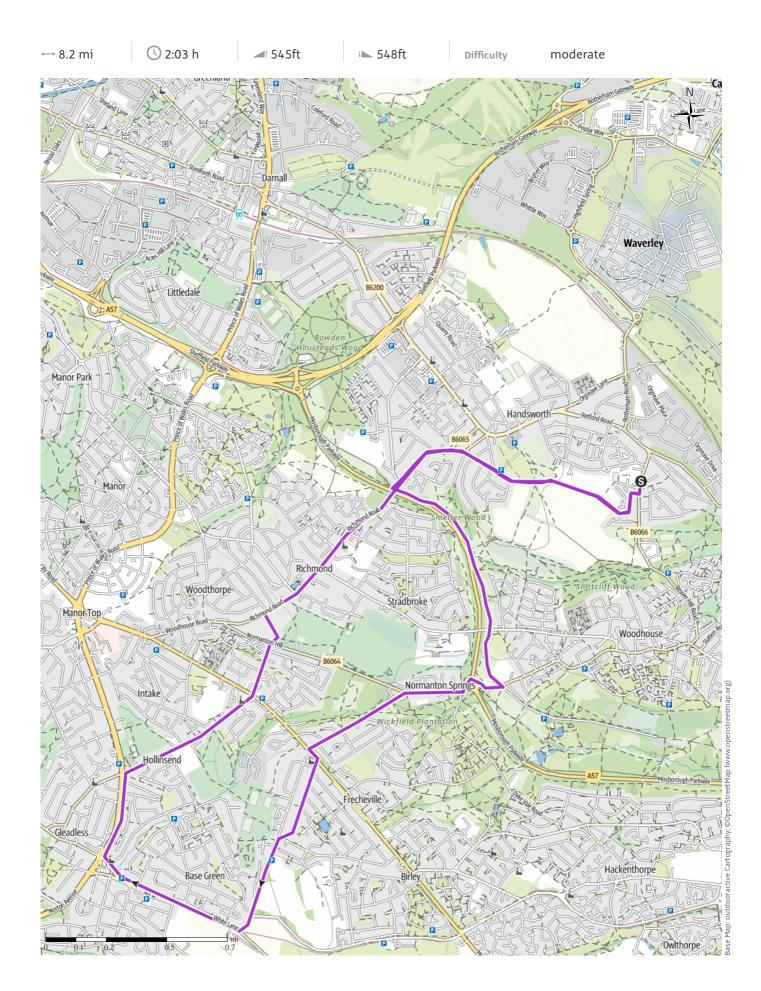
oustead

P

# outdooractive

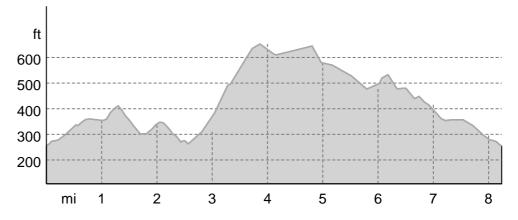
☆ <sub>Running</sub> HRH 16 - Town End Trot

## outdooractive



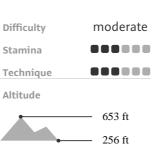
part of outdooractive

### **Elevation profile**



#### route data

Running			
Distance	$\longleftrightarrow$	8.2	mi
Duration	()	2:03	h
Ascent	t	545	ft
Descent		548	ft



<b>Best time</b>	of year
------------------	---------

JAN	FEB	MAR
APR	MAY	JUN
JUL	AUG	SEP
OCT	NOV	DEC

Ratings
---------

Authors

Experience •••••• Landscape •••••• Community

#### More route data



Andrew Lewis Update: May 16, 2022

#### Takeaway route for iPhone and Android



Scan QR code, save this route offline, share with friends and more... Website https://out.ac/IGmWVx

## 🖈 Running HRH 16 - Town End Trot

# outdooractive

### Legend

Topography

y		Topographic signs	
Ŷ	Wood, forest	▲ <u>↓</u>	Summit cross
8-13-13-	Moor, swamp, marsh	• ▲	Elevation point
	Heath	3 { }	Rock
		2	Cave
	Residential area with single building	<b>L</b>	Church
	Industrial area	1	Chapel
	with single building Cemetery	+†+	Cemetery
	Golf course	ш́ш.	Palace/Castle
		<u> </u>	Abbey
	Sportsfield, stadium	3	Monument
	Stadium	ដោ	Ruin
-	Open-air pool	*	Mine
	Vineyard	@ ★	Cairn
Died With	Petrograph	" <b>I</b> " 1	Broadcasting tower
	Country border	$\uparrow$	Windwheel
	State border	€ 🖌	Water-/windmill
	District border	*	Viewpoint
-900	Contour line		
	Special use area		

#### Road and track

A7
B309
L333
048

Nature reserve

#### Lifts and railway

Motorway	<u>—</u> <b>A</b> —	Ropeway lift
Highway	—б—	Gondola lift
Statal road		Chairlift
Road	<u> </u>	Ski-, draglift
Main agricultural road		Aerial ropeways
Agricultural road		Railway
Trail		Suburban train
Via Ferrata		Subway
		Tram
	т	Railway station