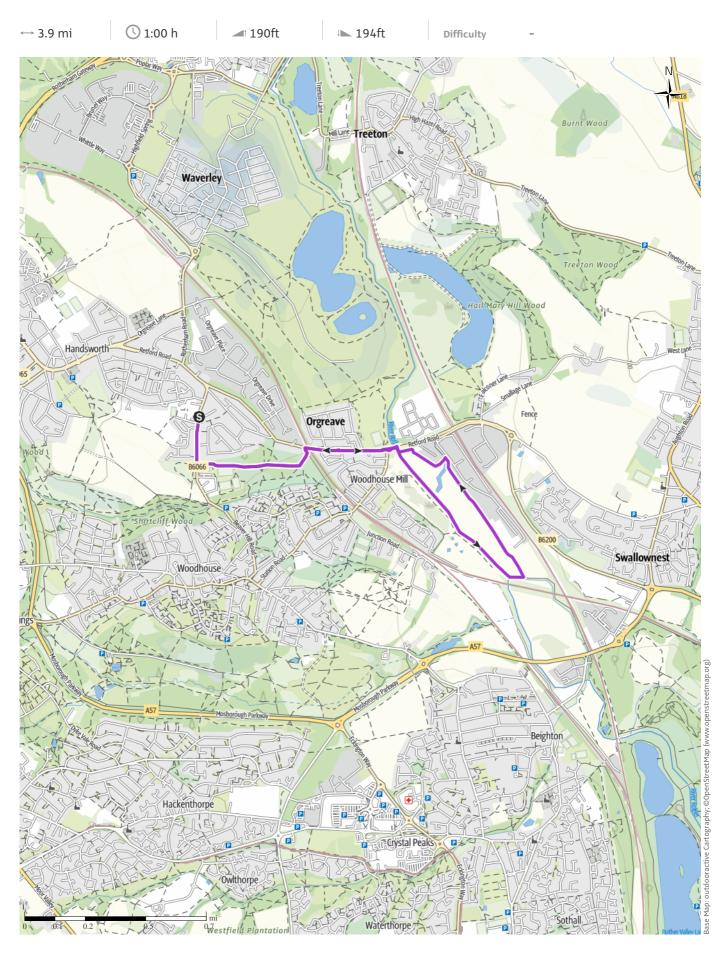
HRH 6 - Washlands Short

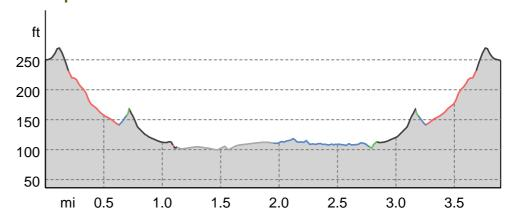


outdooractive

Road surface

Dirt road 0.9 mi Way 0.1 mi Path 0.9 mi Street 1.1 mi Unknown 0.8 mi

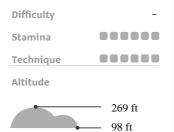
Elevation profile



route data



Distance	\longleftrightarrow	3.9 mi
Duration	()	1:00 h
Ascent		190 ft
Descent	1	194 ft



Best time of year

JAN	FEB	MAR
APR	MAY	JUN
JUL	AUG	SEP
OCT	NOV	DEC

Ratings Authors

Experience Landscape

Community Community

.....

.....

More route data



Andrew Lewis
Update: May 18, 2022

Takeaway route for iPhone and Android



Scan QR code, save this route offline, share with friends and more...

Website

https://out.ac/IBphe0

HRH 6 - Washlands Short

outdooractive

3/3

Legend

Topography		Topographic signs		
φ .	Wood, forest	^ I	Summit cross	
9 - 3- 3-	Moor, swamp, marsh	• 🛦	Elevation point	
	Heath	3 { }	Rock	
		<u>'</u> ہر'	Cave	
	Residential area with single building	L	Church	
-	Industrial area with single building	1	Chapel	
	Cemetery	† [†] †	Cemetery	
	Golf course	u lli n	Palace/Castle	
_	Sportsfield, stadium	1.1.	Abbey	
	Stadium	\$	Monument	
		M	Ruin	
	Open-air pool	*	Mine	
DW 77.24	Vineyard	∅ *	Cairn	
120 11	Petrograph	" 」 "	Broadcasting tower	
	Country border	+	Windwheel	
	State border	₩ ¥	Water-/windmill	
	District border	**	Viewpoint	
900	Contour line			
	Special use area			
_	Nature reserve			
Road and track		Lifts and railway		
A7	Motorway	<u>—————————————————————————————————————</u>	Ropeway lift	
B309	Highway	————	Gondola lift	
L333	Statal road	─ ———	Chairlift	
OA8	Road	— <u>I</u> —	Ski-, draglift	
	Main agricultural road		Aerial ropeways	
	Agricultural road		Railway	
	Trail		Suburban train	
	Via Ferrata		Subway	
			Tram	
		т	Railway station	