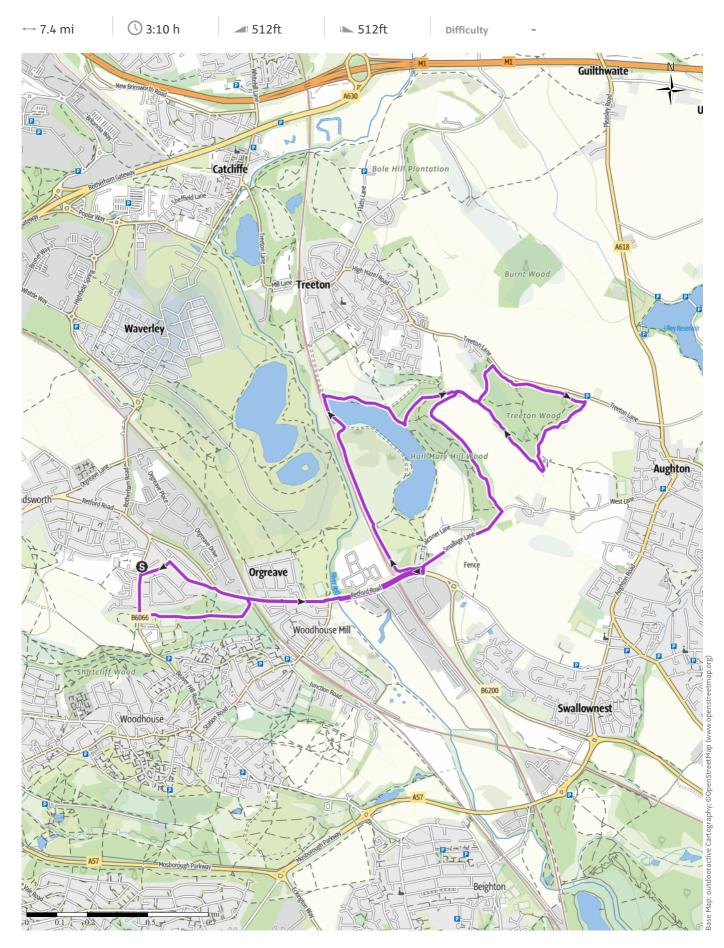
HRH 5 - Treeton Woods



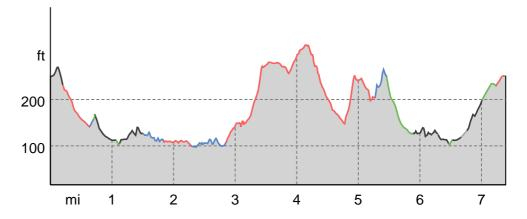
✗ Running HRH 5 - Treeton Woods

outdooractive

Road surface

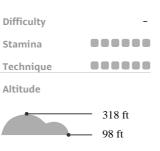
<u> </u>	1.1 mi
— Way	0.9 mi
— Path	3.4 mi
<u> </u>	1.8 mi
— Unknown	0.1 mi





route data

Running				
Distance	\longleftrightarrow	7.4 mi		
Duration	\bigcirc	3:10 h		
Ascent	t	512 ft		
Descent		512 ft		



Best 1	time	of	year
--------	------	----	------

JAN	FEB	MAR
APR	MAY	JUN
JUL	AUG	SEP
OCT	NOV	DEC

Ratings

Authors

Community	
Landscape	
Experience	

More route data



Andrew Lewis Update: May 18, 2022

Takeaway route for iPhone and Android



Scan QR code, save this route offline, share with friends and more... Website https://out.ac/I9SiVP

🖈 Running HRH 5 - Treeton Woods

outdooractive

Legend

Topography

y		Topographic signs	
Ŷ	Wood, forest	▲ <u>↓</u>	Summit cross
8-13-13-	Moor, swamp, marsh	• ▲	Elevation point
	Heath	3 { }	Rock
		2	Cave
	Residential area with single building	L	Church
	Industrial area	1	Chapel
	with single building Cemetery	+†+	Cemetery
	Golf course	ш́ш.	Palace/Castle
		<u> </u>	Abbey
	Sportsfield, stadium	3	Monument
	Stadium	ដោ	Ruin
-	Open-air pool	*	Mine
	Vineyard	∅ *	Cairn
Died of the	Petrograph	"」"团	Broadcasting tower
	Country border	\uparrow	Windwheel
	State border	€ 🖌	Water-/windmill
	District border	*	Viewpoint
-900	Contour line		
	Special use area		

Road and track

A7
B309
L333
0A8

Nature reserve

Lifts and railway

Motorway	<u>—A</u> —	Ropeway lift
Highway	<u>—б</u> —	Gondola lift
Statal road		Chairlift
Road	<u> </u>	Ski-, draglift
Main agricultural road		Aerial ropeways
Agricultural road		Railway
Trail		Suburban train
Via Ferrata		Subway
		Tram
	т	Railway station