0.2

White's Wood

0.7

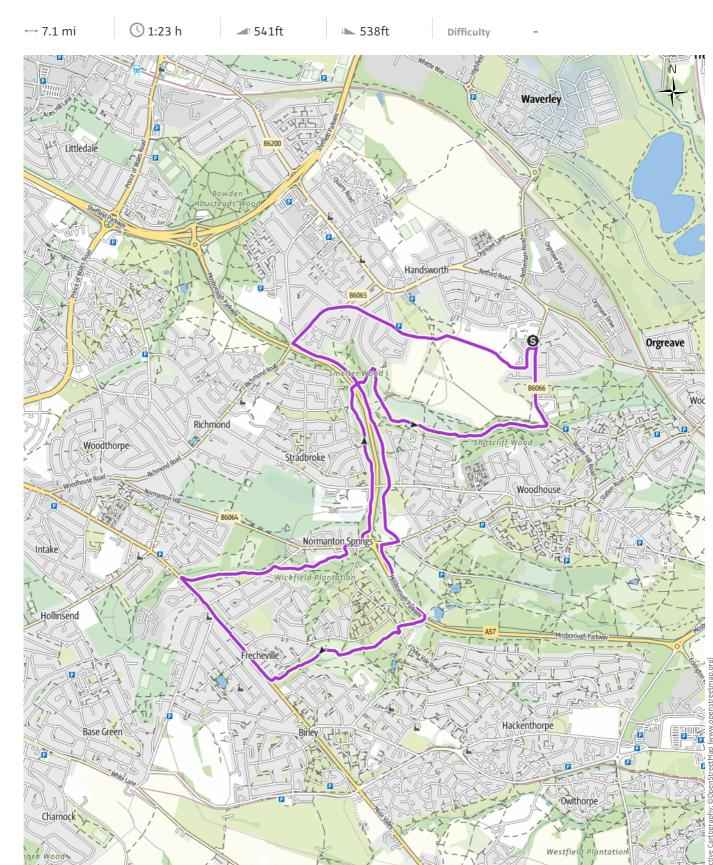
0.5

F

ar Hill

gh Wood

0.1



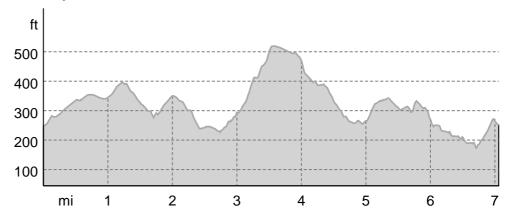
Highlane

# HRH 3 - Silkstone Ravine

犬 Running

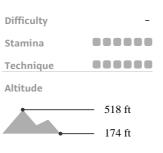
# outdooractive

### **Elevation profile**



### route data

Running			
Distance	$\leftrightarrow$	7.1	mi
Duration	()	1:23	h
Ascent	t	541	ft
Descent		538	ft



Best time	of year
-----------	---------


JAN	FEB	MAR
APR	MAY	JUN
JUL	AUG	SEP
OCT	NOV	DEC

Ratings	
---------	--

Authors

## More route data

Awards





Andrew Lewis Update: May 18, 2022

# Takeaway route for iPhone and Android



Scan QR code, save this route offline, share with friends and more... Website

https://out.ac/I9WbmT

# 🖈 Running HRH 3 - Silkstone Ravine

# outdooractive

# Legend

Topography

ıy		Topographic signs	
Ŷ	Wood, forest	▲ <u>1</u>	Summit cross
24 24 24	Moor, swamp, marsh	• A	Elevation point
	Heath	}{}	Rock
		2	Cave
	Residential area with single building	Ť.	Church
	Industrial area	1	Chapel
	with single building Cemetery	+†+	Cemetery
	Golf course	ш́ш.	Palace/Castle
		<u></u>	Abbey
	Sportsfield, stadium	3	Monument
	Stadium	ដោ	Ruin
	Open-air pool	*	Mine
	Vineyard	@ ★	Cairn
Bird Br	Petrograph	" " 团	Broadcasting tower
	Country border	$\uparrow$	Windwheel
	State border	€ 🖌 🛞	Water-/windmill
	District border	*	Viewpoint
-900	Contour line		
	Special use area		

#### Road and track

A7	Mo
B309	Hi
L333	Sta
048	Ro
	Ma
	Ag
	Tra
	Via

Nature reserve

#### Lifts and railway

Motorway	— <b>————</b>	Ropeway lift
Highway	—-@—	Gondola lift
Statal road	—————————————————————————————————————	Chairlift
Road	— <u>I</u> —	Ski-, draglift
Main agricultural road		Aerial ropeways
Agricultural road		Railway
Trail		Suburban train
Via Ferrata		Subway
		Tram
	т	Railway station